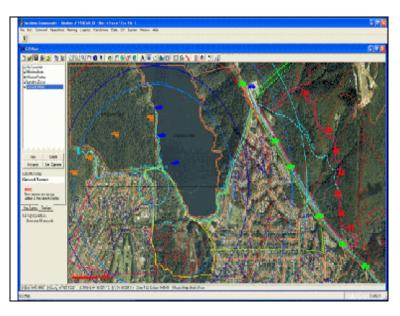


'Incident Commander Pro' Software



Management Tools for Search, Rescue & Emergency Response

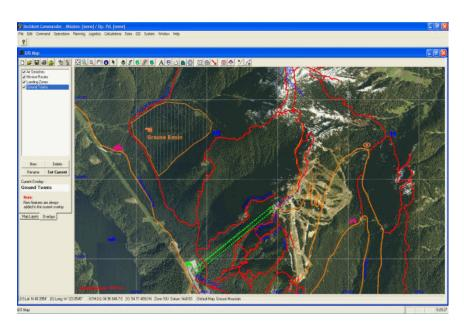
'Incident Commander Pro' - powerful features include:



- Manage Search, Rescue & Emergency-Response missions!
- Integrated GIS Mapping & 'Team Tracker'.
 Familiar NIMS / ICS structure.
- Command, Operations, Planning & Logistics.
- Manages People, Information & Resources.
- Real-Time 'Live' Mission Maps & Status Displays.
- Integrated Planning Information, Data & Images.
- Powerful Logistic, GIS & Manpower Calculators.
- Creates Mission Pre-Plans & Scenario analysis.
- Enhanced Network-Capability for Multi-Users.
 - Extensive Reporting, Exporting & Help.
- Customizable to meet local organization's needs.

Extensive GIS Capabilities

- 'Live-Update' Mission Map display.
- 'Team Tracker' plots team locations.
- Creates Pre-Plan & Mission Maps.
 - Add background map layers.
- Create multiple 'Mylar' map overlays.
- Draw, edit & customize map features.
- Displays a wide range of map-file formats.
- Plot subject distance & direction profiles.
 - Create area probability maps.
 - Export routes to GPS waypoint files.
 - Plots NMEA GPS track-files.
- Loads routes & areas into Assignments.



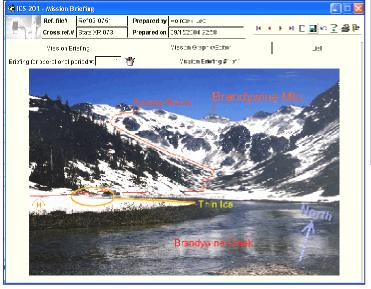


Comprehensive Command Functions

- Thumbnail-Image Organizational ChartDetailed Mission Objectives
- Editable, Graphic Mission Briefing Form
 - Extensive Mission Status Summary
 - Mission Report
 - Missing Person Incident Summary

Real-Time Operations Displays

- Mission Statistics Dashboard
 - Mission Status Display
 - Personnel Status Display
 - Resource Status



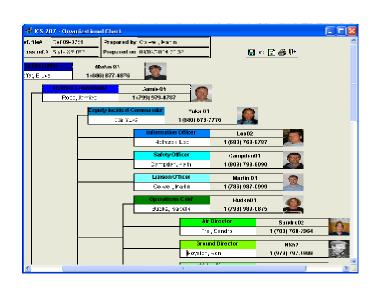


Enhanced Planning Functionality

- Missing Person Questionnaire
- -Screen Background Image & Logo
- Mission Routes Mission Areas
- Operations Plan Assignment Forms

Integrated Logistic Functionality

- Communications Log
- Communications Plan
- Mission Medical Plan
- Check-In Personnel



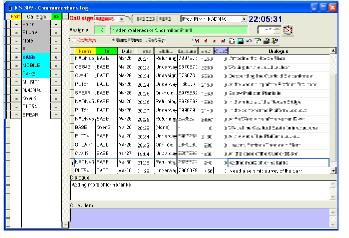
Powerful Calculations Functions

- Gridsearch Calculator Lat-Long / UTM Converter
- Numeric Calculator Area Size & Route Length



Comprehensive User Data Information

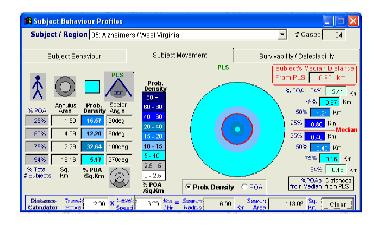
- Personnel Table
- Organizations
- Default Routes
- Default Areas
- Default Medical Plan
- Default Communications Plan
- Resource Types



Other advanced program features include:

Detailed Planning Datasets

- POD Tables- Subject Behavioral Profiles- Travel Speeds- Mission Types- Pre-Plan Notebook





- 'Self-Healing' Multi-User Network Capability.
- Incident Notepads, Comprehensive Context-Sensitive Help.
 - Easy Quick Start Wizard.
 - Permanent Notepad links to existing user documents.
 - Powerful Printing & Export Functionality.



SAR Technology Inc.

5268 Sprucefeild Road, West Vancouver, B.C., Canada V7W 2X6 *Phone:* (604) 590-7419 / (604) 921-2488 Fax (604) 921-248

http://sartechnology.ca s

sartechnology@telus.net